Review of International American Studies RIAS Vol. 11, Spring–Summer № 1/2018 ISSN 1991–2773



## PHOTO ESSAY: RE-MAPPING THE US-MEXICO BORDER/LANDS

The United States-Mexico international border has been unilaterally re-mapped by the US government for almost three decades. In the early 1990s, during the presidency of Bill Clinton, "Operation Hold the Line" in El Paso, Texas (1993); "Operation Gatekeeper" in San Diego, California (1994); "Operation Rio Grande" in McAllen, Texas (1994); and "Operation Safeguard" in the Tucson, Arizona Sector, which covers most of southern New Mexico (1994) contributed to the increased militarization of the US-Mexico border–a militarization that served the purpose, at that time, to help deter unauthorized entries into the United States.

The deadly attacks on the United States by Al Qaeda on September 11, 2001 led to the passage of the USA Patriot Act of 2001. In December 2005, the Sensenbrenner Immigration Bill (H.R. 4437, "The Border Protection, Anti-terrorism, and Illegal Immigration Control Act of 2005"), a response to terrorist threats that included the arbitrary criminalization of undocumented immigrants, was passed in the House of Representatives. Although H.R. 4437 failed in the Senate in the spring of 2006, the criminalization of Latino immigrants in this bill led to an extraordinary, well-organized reaction and mobilization on the part of the Latino community across the continental United States. It was in this highly politicized context that partly as a result of the Latino immigrant marches, on October 26, 2006, President George W. Bush signed the "Secure Fence Act of 2006" (Public Law 109–367). In addition to authorizing additional vehicle barriers, border inspection Alejandro Lugo Arizona State University USA stations as well as advanced technology to reinforce the border, the main goal of the Secure Fence Act was to 'protect' the nation by building 700 miles of physical barriers along the US-Mexico border. Congress approved \$1.2 billion dollars for the Act's implementation. Although by 2009 the Department of Homeland Security had erected approximately 600 miles of barriers, by 2011, the US government cancelled the project's further implementation due to its unexpected and unplanned financial costs.

With respect to the security features related to the border areas covered by this essay's photographs, the Secure Fence Act states that "the Secretary of Homeland Security shall provide for...2 layers of reinforced fencing, the installation of additional physical barriers, roads, lighting, cameras, and sensors—(ii) extending from 10 miles west of Calexico, California, port of entry to 5 miles east of the Douglas, Arizona, port of entry; (iii) extending from 5 miles west of Columbus, New Mexico, port of entry to 10 miles east of El Paso, Texas."

Several of the photographs in this essay show sections of the current fence or wall at the US-Mexico border that resulted from the Secure Fence Act of 2006. The fence or wall images are then intended, on my part, to be juxtaposed with borderland images that capture the social and political relations that manifest the complex ways the borderlands are being remapped through walls and their consequences—all in the context of the still so-called 'American Dream.' The goal of the photo essay is to help identify the different ways the remapping of the US-Mexico border itself is being carried out, with or without the "great, beautiful wall" Donald Trump and his supporters are currently imagining and proposing.<sup>1</sup>

Walls, Material and Rhetorical: Past, Present, and Future

> 1. I would like to thank all the "Walls" panel participants at the IASA's 8<sup>th</sup> World Congress in Laredo, Texas, especially Virginia Dominguez, for organizing such a much-needed session and for inviting me to participate. I also would like to thank both Virginia and Giorgio Mariani, for considering this photo essay for this particular volume and for our intellectual conversation about world borders throughout the years. Lastly, I would like to thank Margaret Dorsey and Miguel Diaz-Barriga as well as Theresa Avila for their respective collaboration with me on the exhibition of several of my photos both in New York City and in Tempe, Arizona, respectively. The border photographs of Nogales, Arizona and Nogales, Sonora were exhibited in 2017 from April 6<sup>th</sup> to August 1<sup>st</sup> at Arizona State University's Hayden Library as part of the exhibit, "Greater


RIAS VOL. 11, SPRING-SUMMER Nº 1/2018



REVIEW OF INTERNATIONAL AMERICAN STUDIES Alejandro Lugo Arizona State University USA

In Search of the American Dream / Buscando del Sueño Americano (from Series: "Cruces: Crosses and Crossings"), 2004

Arizona: Mapping Place, History and Transformation", co-curated by Theresa Avila and myself. The photographs of the Statue of Liberty and the White House, as well the photographs that cover the Paso del Norte region, which include southern New Mexico and the El Paso, Texas-Ciudad Juarez, Mexico border, were exhibited in 2016 from June 2<sup>nd</sup> to July 30<sup>th</sup> at the Apexart Gallery in New York City as part of the exhibit, "Fencing in Democracy," organized and curated by Miguel Diaz-Barriga and Margaret Dorsey.



RIAS VOL. 11, SPRING–SUMMER Nº 1/2018

Statue of Liberty Turns Its Back on Mexican Immigrants La Estatua de la Libertad le da la Espalda a Inmigrantes Mexicanos (from Series: "De Espaldas/Seen From the Back"), 2008



REVIEW OF INTERNATIONAL AMERICAN STUDIES Alejandro Lugo Arizona State University USA

Fenced White House Welcomes Latino Immigrants (2006–2016) La Casa Blanca Encerrada da Bienvenida a Inmigrantes Latinos (2006–2016) (from Series: "Cruces: Crosses and Crossings"), 2008



RIAS VOL. 11, SPRING–SUMMER Nº 1/2018

Twenty-First Century Pioneers in Arizona Pioneros del Siglo Veinte-y-Uno en Arizona (from Series: "De Espaldas/Seen From the Back"), 2016



Border Patrol Waiting Patrulla Fronteriza Esperando (from Series: "De Espaldas/Seen from the Back"), 2016



Crossing the Bridge: Welcome to the United States Cruzando el Puente: Bienvenidos a los Estados Unidos (from Series: "Cruces: Crosses and Crossings"), 2016

Alejandro Lugo Arizona State University USA



Border Wall at Paso del Norte Muralla Fronteriza en Paso del Norte (from Series: "Cruces: Crosses and Crossings"), 2016



Border wall between Gadsden, Arizona, and Baja California State, 2016



Alejandro Lugo Arizona State University USA

Border wall between Nogales, Arizona and Nogales, Sonora (view from McDonalds), 2017




Border wall view from major street in Nogales, Arizona, 2017




Border wall view from the Mexican side in Nogales, Sonora, 2017

RIAS VOL. 11, SPRING–SUMMER N<sup>0</sup> 1/2018




REVIEW OF INTERNATIONAL AMERICAN STUDIES Alejandro Lugo Arizona State University USA

Border wall view from parking lot in Nogales, Arizona, 2017



RIAS VOL. 11, SPRING-SUMMER Nº 1/2018

Border wall between Calexico, California and Mexicali, Baja California, 2017



REVIEW OF INTERNATIONAL AMERICAN STUDIES Alejandro Lugo Arizona State University USA

American Eagle at the Calexico-Mexicali wall, 2017